PENQUIS DISTRICT:

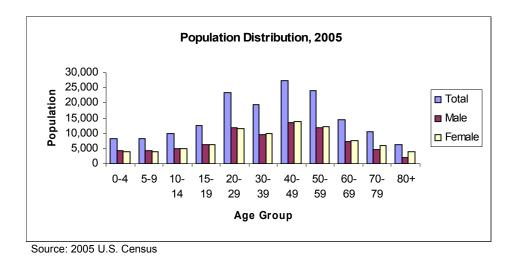
Demographics

Population

The distribution of age, race, and gender in a population is a basic consideration in defining public health priorities, as many health behaviors and outcomes differ by these factors

	Penquis District Number	Penquis District: % of Maine	Maine State
Total Population	164,765	12.5%	1,321,574
Population Density (People/Square Mile)	22.4	N/A	42.8

Source: 2006 U.S. Census

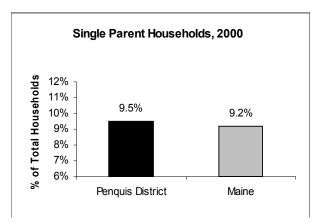


Population Distribution By Age Group in District and State											
Age Group:	0-4	5-9	10-1 4	15-1 9	20-29	30-39	40-49	50-59	60-69	70-7 9	80+
Distric											
t	5.1%	5.1%	5.9%	7.6%	14.1%	11.9%	16.6%	14.7%	8.9%	6.4%	3.7%
State	5.1%	5.4%	6.3%	7.1%	11.9%	12.5%	16.8%	15.0%	9.1%	6.5%	4.2%
Distric	8,36	8,35	9,75	12,5	23,28	19,58	27,30	24,13	14,60	10,5	6,162

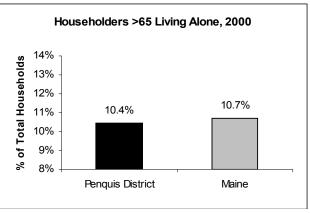
MAINE CDC - December 2007

t	2	8	4	98	1	9	3	6	1	98	
State	67,6	70,7	82,8	93,7	157,8	165,5	222,6	198,7	119,7	86,2	55,71
	60	65	80	88	10	90	43	10	80	41	0

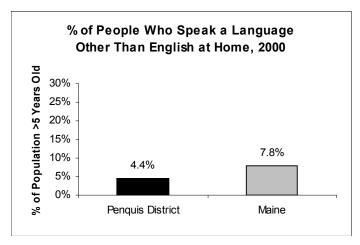
Source: 2005 U.S. Census



Source:2000 U.S. Census



Source:2000 U.S. Census



Source: 2000 U.S. Census; % among people >5years

MAINE CDC - December 2007

Source: 2000 U.S. Census

	Penquis District Number	Penquis District Percent (± Margin of Error)	Maine State Percent (± Margin of Error)
Total Households	65,374		
Single-Parent Households (With Children <18)	6,197	9.5 (±0.2)	9.2 (±0.1)
Householder >65 Living Alone	6,829	10.4 (±0.2)	10.7 (±0.1)
People (>5 Years Old) Who Speak a Language Other Than English At Home	6,818	4.4 (±0.1)	7.8 (±0.1)